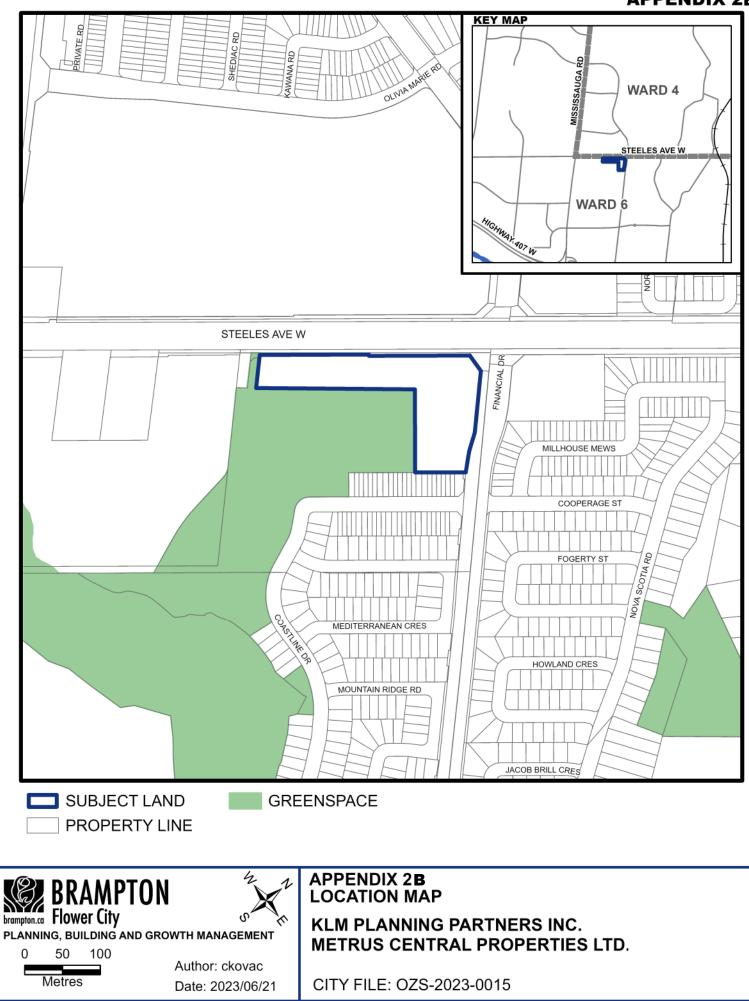
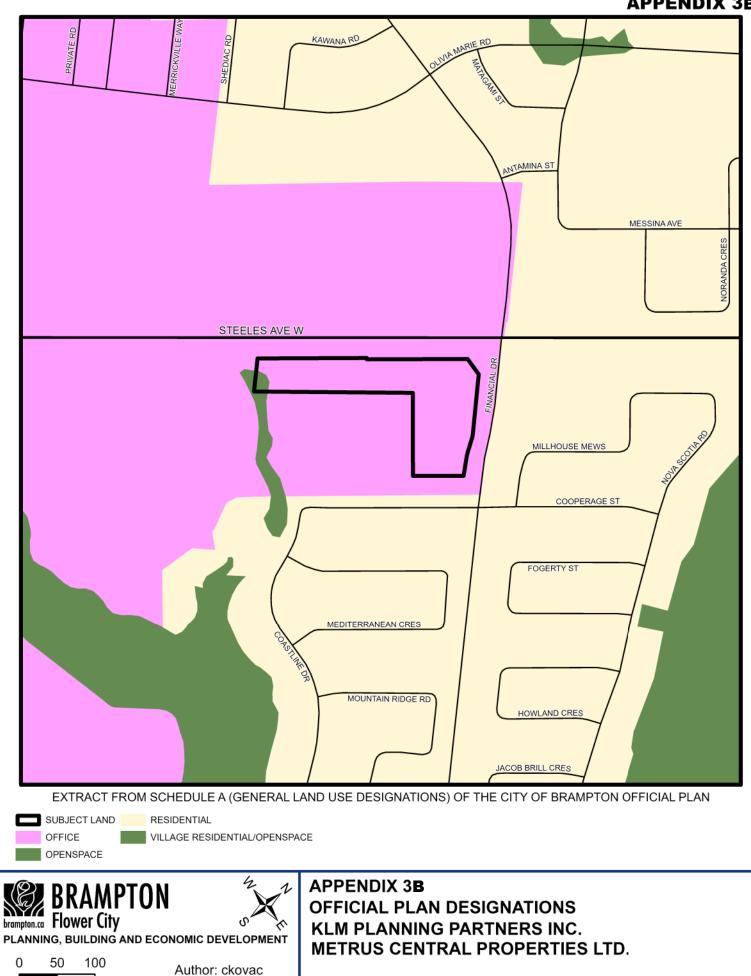
APPENDIX 2B



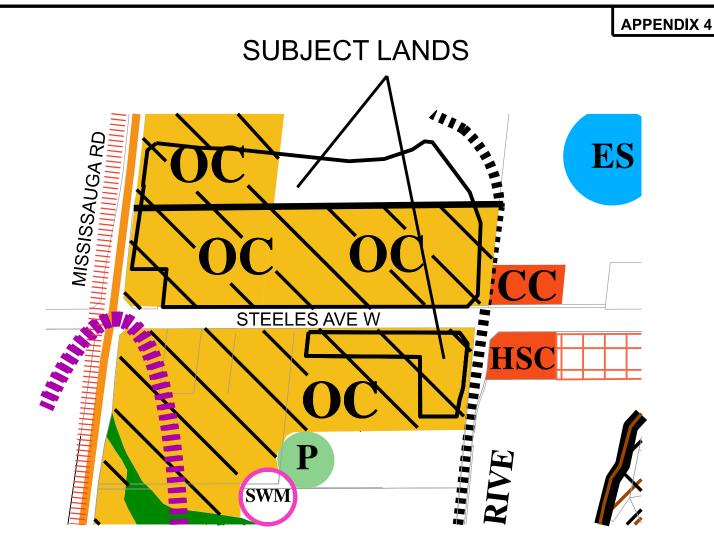
APPENDIX 3B



CITY FILE: OZS-2023-0015

Date: 2023/06/21

Metres



EXTRACT FROM SCHEDULE SP40(C) OF THE DOCUMENT KNOWN AS THE BRAM WEST SECONDARY PLAN

OPEN SPACE: Valleyland

Parkette



Ρ

SWM Facility (Quantity) INSTITUTIONAL:



Elementary School ROAD NETWORK:

Major Collector Roads (26-30 metres) Minor Collector Roads (23-26 metres)



EMPLOYMENT: Hwy & Service Commercial Convenience Commercial Office Centre

RESIDENTIAL:



Low / Medium Density



Medium Density Churchville Heritage Conservation District



Secondary Plan Area Boundary





APPENDIX 4 SECONDARY

SECONDARY PLAN DESIGNATIONS

KLM PLANNING PARTNERS INC. METRUS CENTRAL PROPERTIES LTD.

Drawn By: XX Date: YYYY MM DD

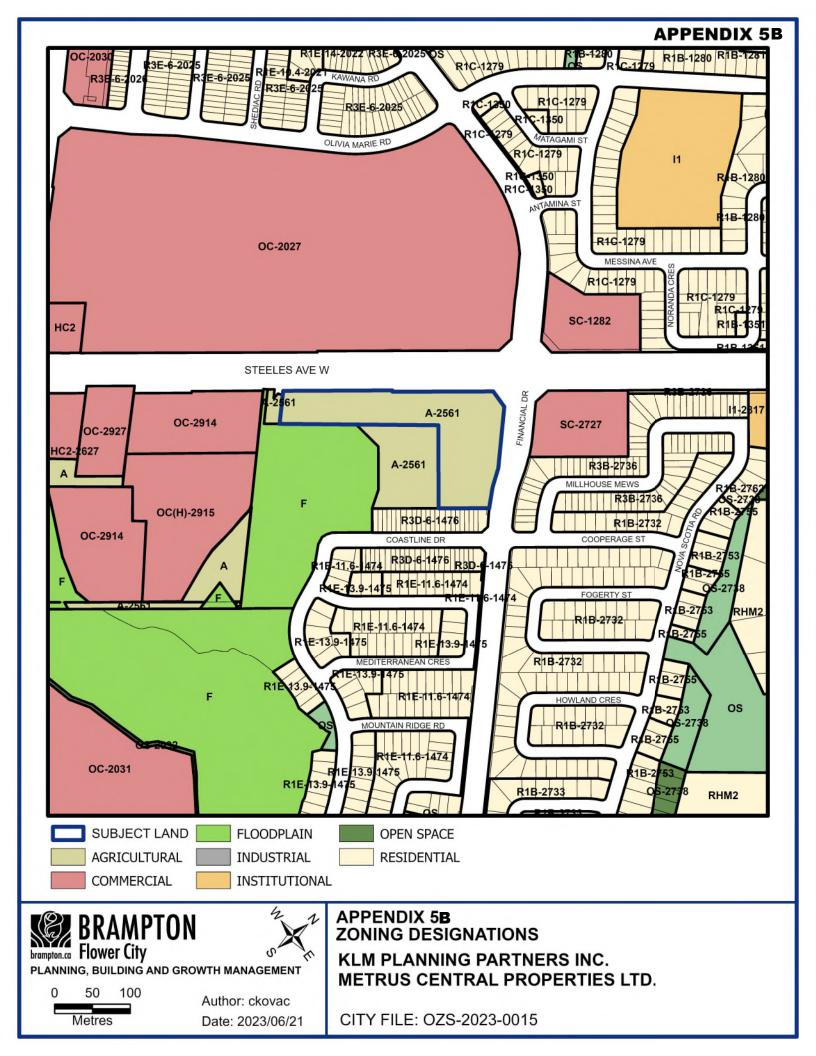
CITY FILE: OZS-2023-0015& OZS-2023-0014

Appendix 4B

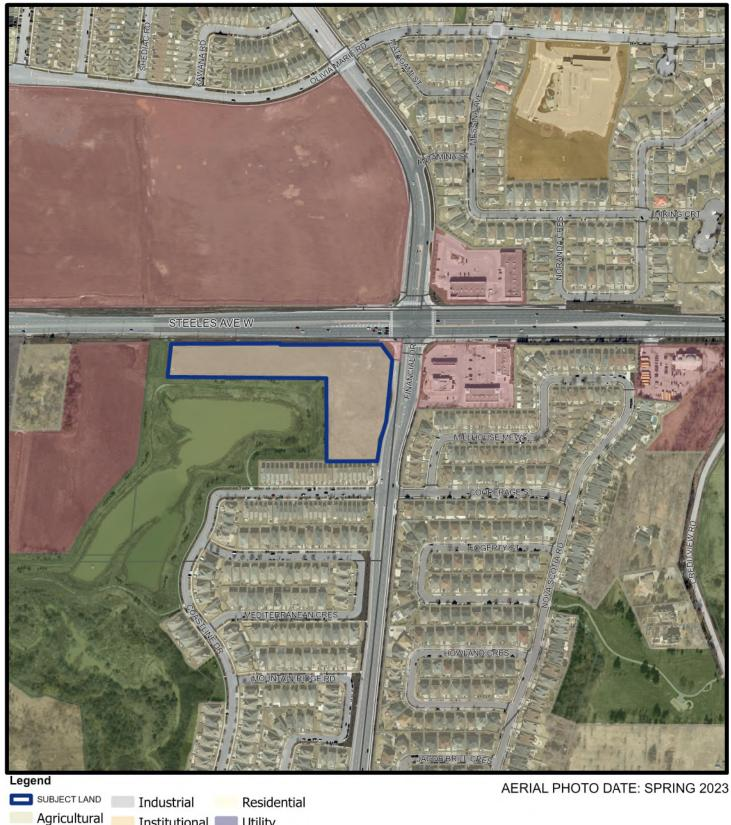


Author: ckovac Date: 2023/06/21 KLM PLANNING PARTNERS INC. METRUS CENTRAL PROPERTIES LTD.


CITY FILE: OZS-2023-0015



APPENDIX 6B



Institutional Utility Commercial Open Space



Metres

APPENDIX 6B AERIAL & EXISTING LAND USE KLM PLANNING PARTNERS INC. METRUS CENTRAL PROPERTIES LTD.

CITY FILE: OZS-2023-0015