

MOUNT PLEASANT VILLAGE - PUBLIC MEETING

Bovaird Drive West and Creditview Road February 12, 2024



SITE LOCATION





AREA DEVELOPMENTS

2

UTAL

4

Bovaird Dr W

gerfeld Dr

Lagerfeld Dr

1-5

Bovaird Dr

3

	No	Address	Status	Application Type	Development Summary
王さんで	1	15-25 Lagerfeld Drive	Under review	Site Plan Application (SPA- 2022-0152)	 Two towers - 32 and 34 storeys Unit count - 671 units Total GFA - 65,156 square metres
11/200	2	2036 Bovaird Drive West	Under review	OPA, ZBA, Draft Plan of Subdivision (OZS-2023-0010)	 Four-storey stacked townhouses and three high rise mixed use buildings Unit count - 1,302 residential units
and a marked	3	10124 and 10244 Mississauga Road	Registration	OPA, ZBA, Draft Plan of Subdivision (OZS-2021-0052)	 860 low-density dwelling units 650+ medium and high density dwelling units
and a state	4	15-25 All Nations Drive	Under construction		 Two residential buildings – 6 storeys each Unit count – 158 units
and and	5	10-40 Lagerfeld Drive	Under construction		Four residential buildings, including a 26 storey condominium

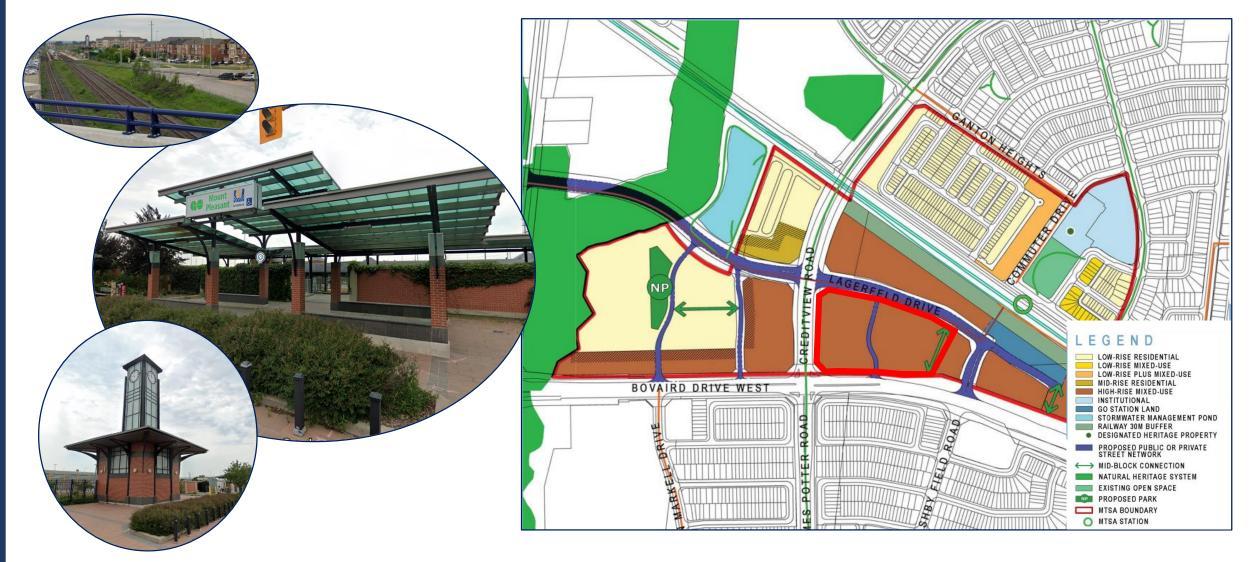
APPLICATIONS SUBMITTED

- Zoning By-law Amendment

 Increase permitted height
 Reduction in parking
- Draft Plan of Subdivision
 - Enable comprehensive redevelopment of site
 - Create a complete, mixed-use, transit-supportive, and walkable community
 - Convey the proposed public road to the City



POLICY & REGULATORY CONTEXT



THE PROPOSAL - DEVELOPMENT VISION & DESIGN PRINCIPLES



Site Statistics Summary:

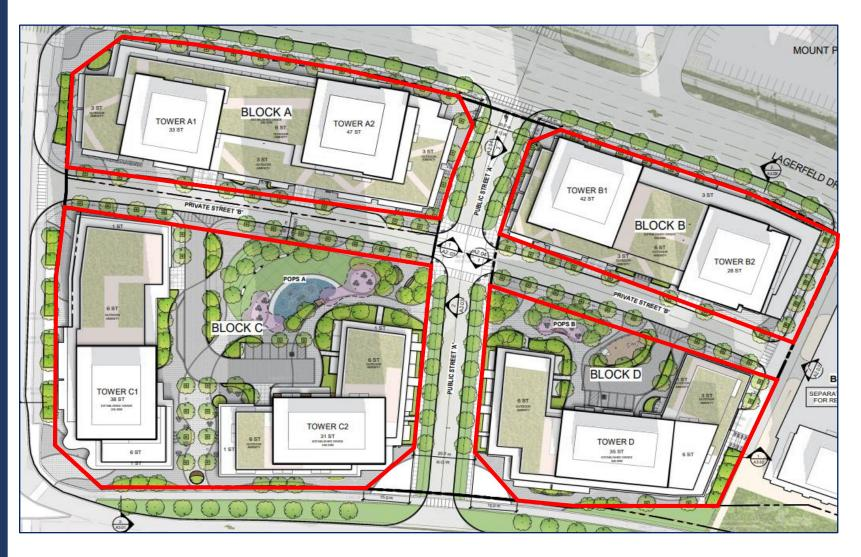
- 195,303 sq.m. Total GFA
- 191,858 sq.m. Residential GFA
- 3,445 sq.m. Retail GFA
- 2,801 Units
- 2,204 Parking Spaces
- 2,626 sq.m. Park Space (POPS)

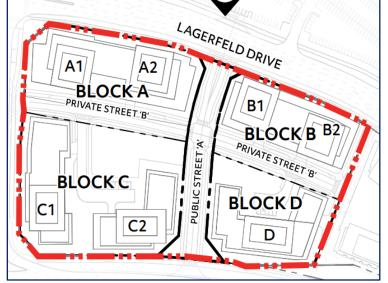
Vision and Principles:

- Abutting Mount Pleasant GO Station
- Surrounding area high-rise development
- Complete, walkable, and transit-supportive community
- Retail animation along frontages
- Gateway to Mount Pleasant community
- Varied and dynamic skyline

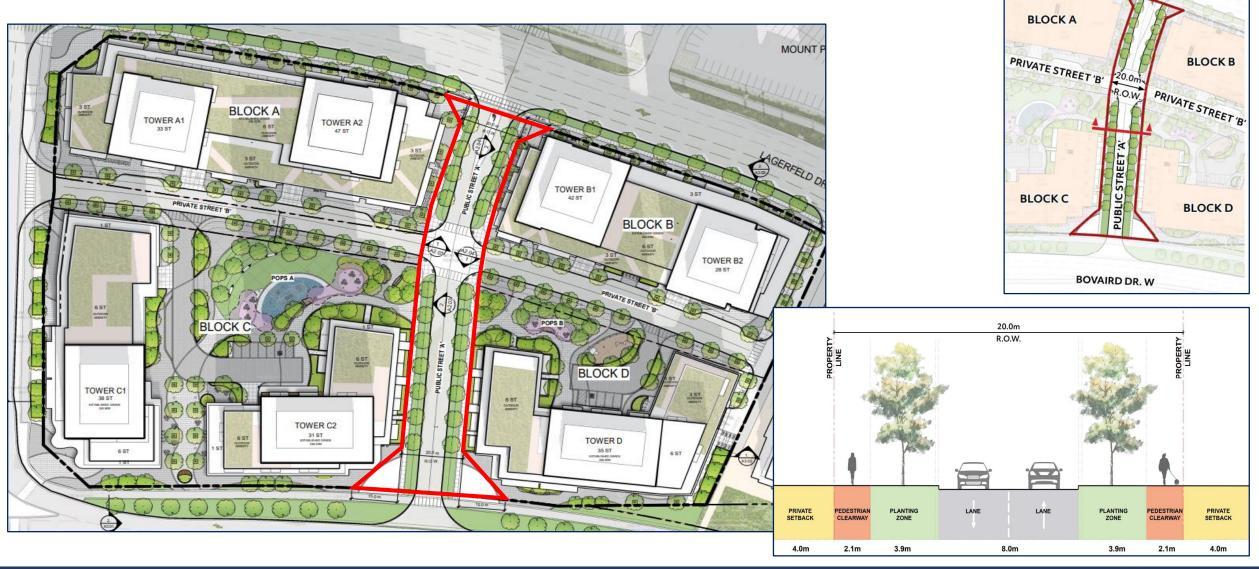


THE PROPOSAL – BLOCK PATTERN



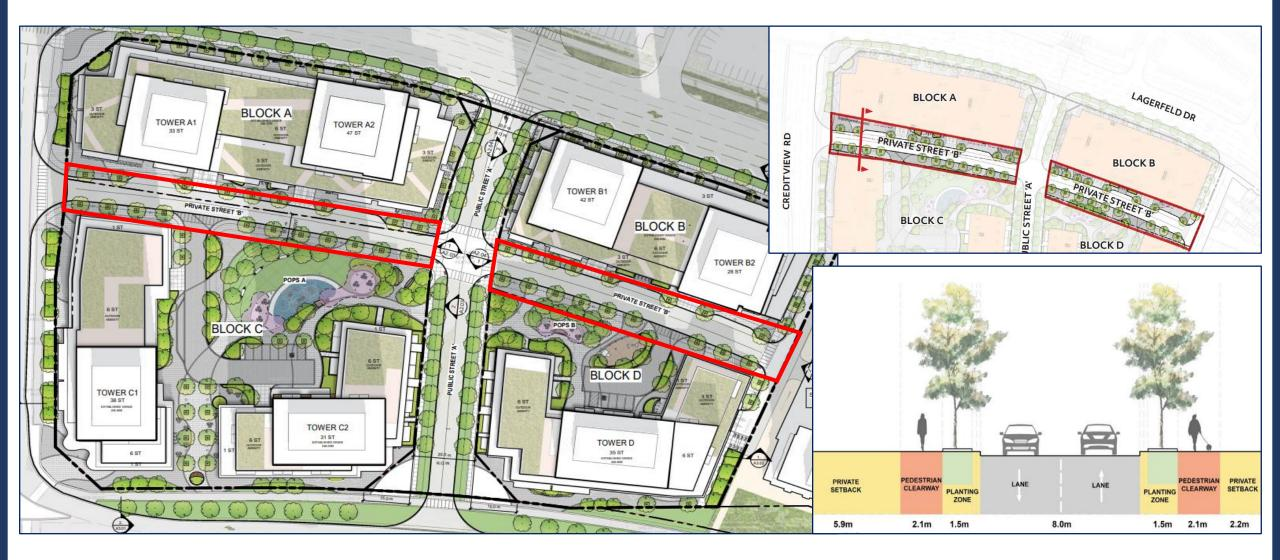


THE PROPOSAL – PUBLIC ROAD NETWORK




LAGERFELD DR

THE PROPOSAL – PRIVATE ROAD NETWORK




THE PROPOSAL – STREETSCAPE

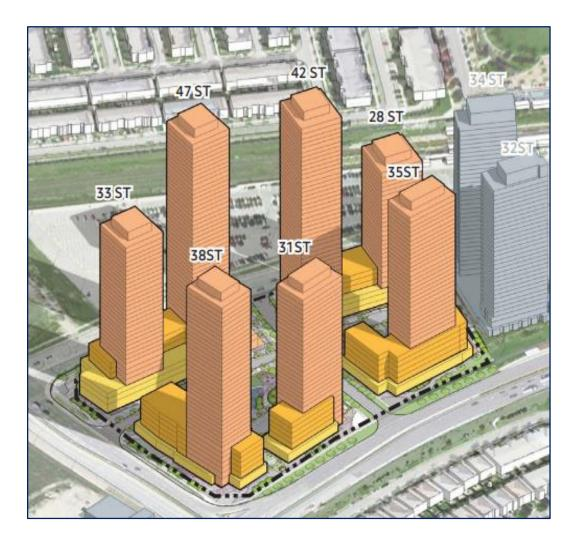




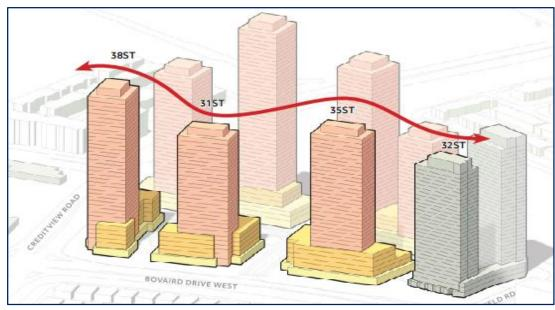




THE PROPOSAL - HEIGHT







THE PROPOSAL – PARKS AND OPEN SPACE



THE PROPOSAL – PARKS AND OPEN SPACE



THE PROPOSAL – PARKS AND OPEN SPACE



THE PROPOSAL - GATEWAY











THANK YOU

