10020 Mississauga Road, Heritage Impact Assessment Addendum, Documentation and Salvage Plan, Interpretation Plan and Heritage Permit Application Recommendation Report



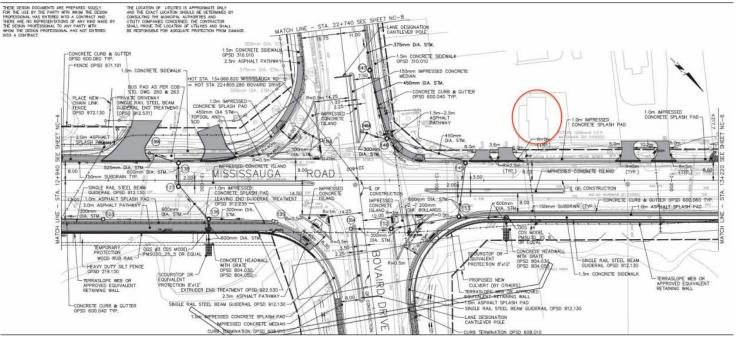
Aerial image of the subject site (ERA, HIA)



The Apple Factory prior to its closure at the end of 2023 (ERA, 2023).



The farmhouse at 10020 Mississauga Road (ERA, 2024).

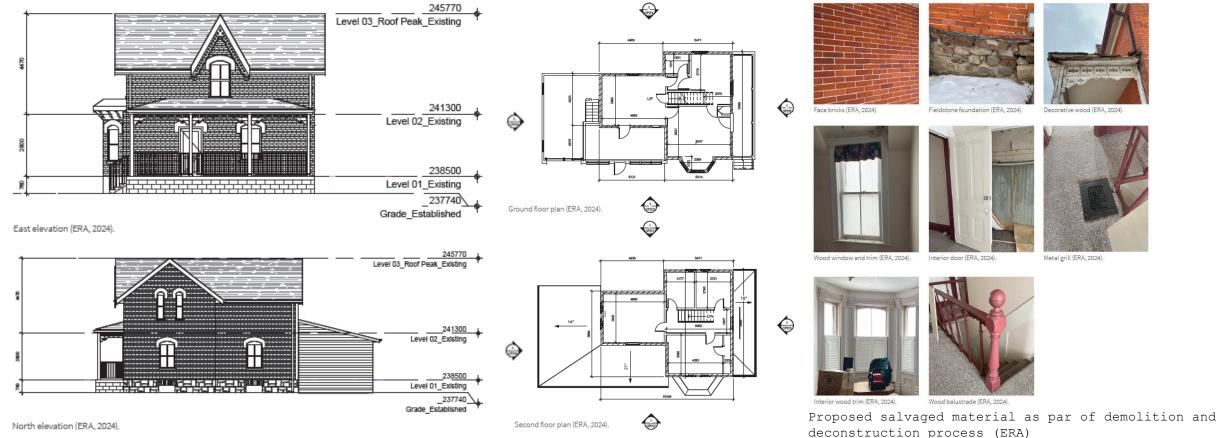


2017 Improvements at intersection of Bovaird Drive and Mississauga Road. The circle marks the location of the subject residence at 10020 Mississauga Road (ERA, HIA, 2016)



Rendering of the previous proposal (Architecture Unfolded, 2023).

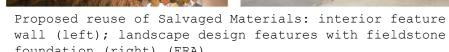
## 10020 Mississauga Road, Documentation and Salvage Plan



Measure drawing documentation (ERA, Documentation report)



Exterior and Interior photographic documentation (ERA, Documentation report)



## 10020 Mississauga Road, Interpretation Plan

Revised site plan (Architecture Unfolded, 2024; annotated by ERA).



1" THICK STEEL BOX FRAME WELDED TO STRUC PANEL

THICK STEEL

STRUCTURAL PANEL

ACRYLIC GRAPHIC PANEL

1" THICK STEEL BASE PLATE

MIN. 2% SLOPE CONCRETE BASE Public Art: Theme of Rural Economies, in particular the Site's historical association with the Apple Factory, by drawing inspiration from archival materials. Figure here shows example of one such public art by artist Eldon Garnet at 582 Sherborne St

> Salvaged Brick Feature Wall : Theme of Rural Economies, in particular the Site's historical association with the Apple Factory, by drawing inspiration from archival materials.

Plaque Installation: This installation consists of a freestanding plaque in the public realm interpreting both of the WITH INFO TEXT AND IMAGES Site's historical themes. The plaque would be located near Mississauga Road at the entrance to the promenade/amenity space



Landscape Elements: This installation consists of a series of landscape elements in the new public realm interpreting the theme of Evolving Landscapes, especifically the Site's rural and agricultural heritage





