## APPLICATION TO AMEND THE OFFICIAL PLAN AND ZONING BY-LAW

To permit the development of a 14-storey mixed-use building with 206 units, 341 parking spaces, and commercial uses at grade

1466, 1478, 1490 Queen Street West & 9021 and 9025 Creditview Road City of Brampton File: OZS-2025-0002

Application by:

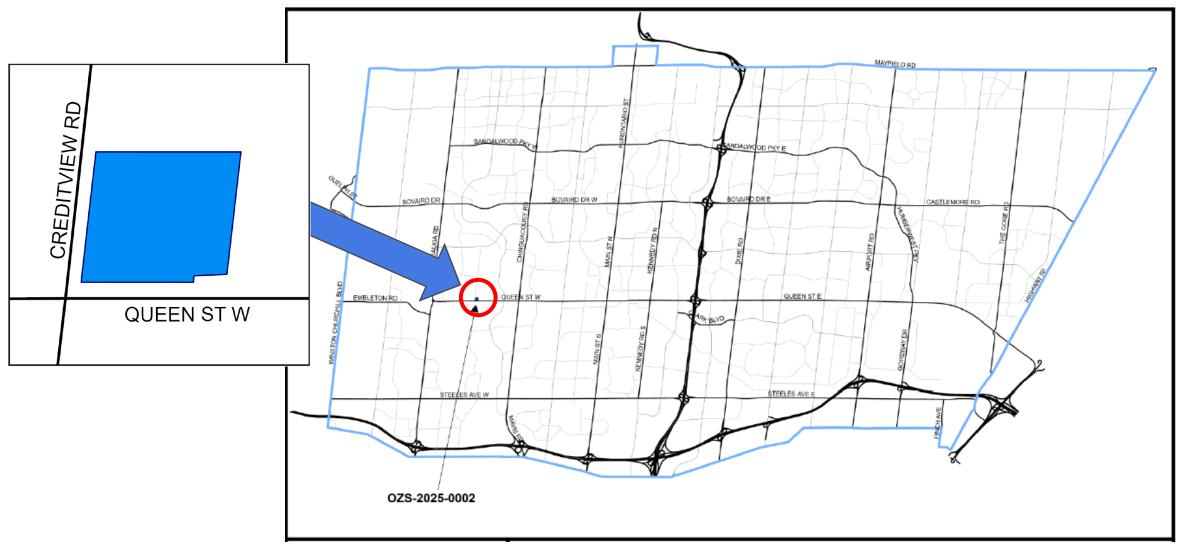
Glen Schnarr & Associates Inc. on behalf of Chatrath Holdings Inc.

WARD: 5

REGIONAL COUNCILLOR: ROWENA SANTOS REGIONAL COUNCILLOR: PAUL VINCENTE



# LOCATION OF SUBJECT PROPERTY





# **AREA CONTEXT**



#### **North: Residential**

Residential lands generally consisting of single detached dwellings.

#### **South: Residential**

Queen St W, beyond which are lands generally consisting of single detached dwellings, lands subject to a future development application, and a valleyland/watercourse corridor.

#### **East: Institutional, Residential**

Immediately east is an existing day nursery, beyond which are lands comprising of single detached dwelling. and natural heritage systems

#### **West: Residential**

Creditview Rd, beyond which are single detached dwellings and lands subject to a future residential development application







# **Aerial View**



# SITE VISIT



Viewpoint looking north-west to the site from Queen Street West



Viewpoint looking east to the site from Creditview Road



Viewpoint looking north-east to the site from the intersection of Creditview Road & Queen Street West

# DEVELOPMENT PROPOSAL

# An application to amend the Official Plan and Zoning By-law

To facilitate the development of a 14-storey mixed-use building.

#### Further details include:

- Residential Apartment Units 206 units
  - 1 bedroom 121 units
  - 2 bedroom 81 units
  - 3 bedroom 4 units
- Total Parking Provided 341 spaces
  - Residential 184 spaces
  - Commercial 116 spaces
  - Visitors 41 spaces
- Total Bicycle Parking Spaces 144 spaces
- Proposed Amenity Area 183 square metres
- Proposed commercial area 2,197 square metres
- Proposed Floor Space Index (FSI) 3.28
- Two (2) vehicular access points along Creditview Road and Queen Street West







## PLANNING FRAMEWORK SUMMARY









#### The application will be evaluated based on:

- The Planning Act
- Provincial Planning Statement (2024)
- City of Brampton Official Plan (2006)
- Brampton Plan (2023)
- Credit Valley Secondary Plan Secondary Plan (SP45)

#### Also following the principles of:

Brampton 2040 Vision

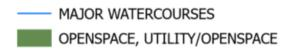


## CURRENT PLANNING CONTEXT: OFFICIAL PLAN DESIGNATION



- OP Land Use Designation: Residential and Open Space
- Permitted Uses in the Residential Designation: Free-standing or mixed-use development that include a full range of dwelling types from single-detached houses to high-rise apartments.
- Permitted Uses in the Open Space Designation: These features include public and private open space, valleylands/watercourse corridors, wetlands and woodlands.

An amendment to the Official Plan is <u>required</u> to permit residential development within the Open Space lands.



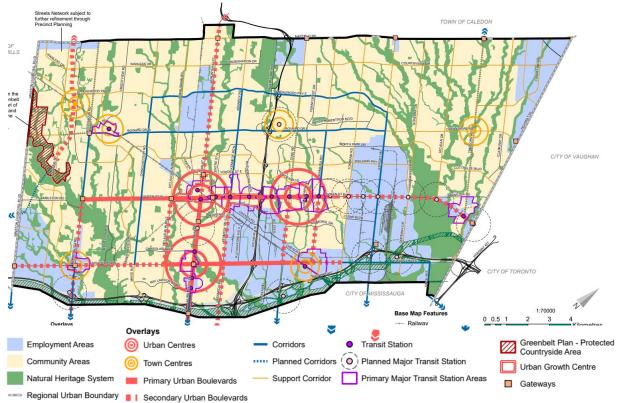


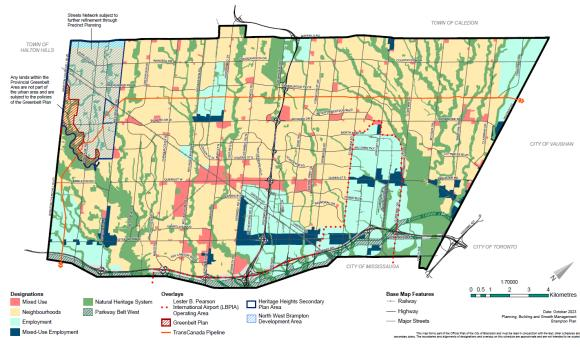




## **CURRENT PLANNING CONTEXT: BRAMPTON PLAN**

- Designated 'Community Areas' and 'Natural Heritage System' within Schedule 1A – City Structure of Brampton Plan
- Designated 'Neighbourhoods' and 'Natural Heritage System' within Schedule 2 – Designations of Brampton Plan





Schedule 2 - Designations





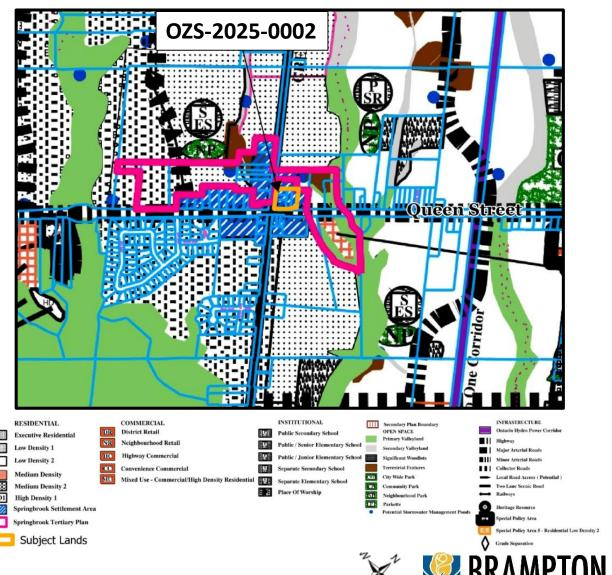
### CURRENT PLANNING CONTEXT: SECONDARY PLAN DESIGNATION

#### **Credit Valley Secondary Plan Secondary Plan (Area 45)**

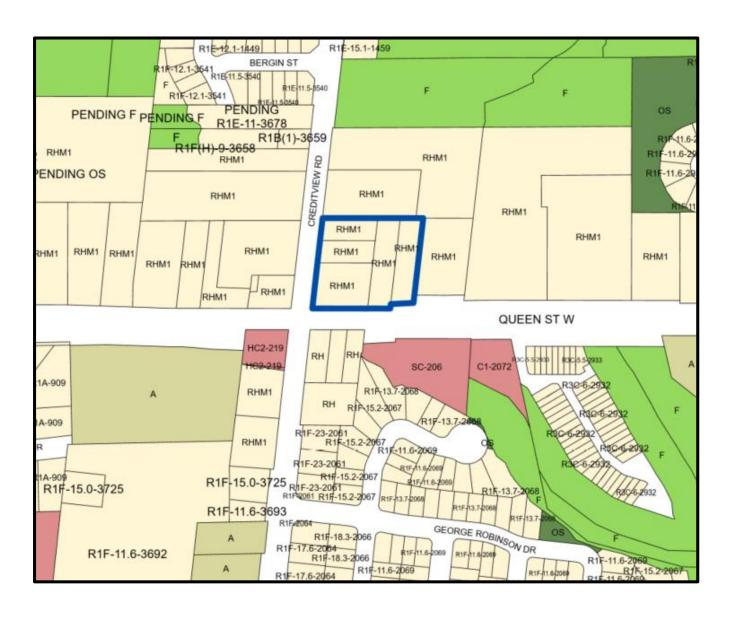
#### **Land Use Designation: Springbrook Settlement Area**

- New residential development adjacent to the Springbrook Settlement Area shall be developed in a manner that is compatible with the scale and character of the historic hamlet.
- On October 18, 2023, the City of Brampton adopted a City-initiated OPA to the Credit Valley Secondary Plan to add lands to the Springbrook Tertiary Plan to the increase in height and density for lands fronting onto Queen St W.
- The City-initiated OPA has been appealed, and therefore its policies are not in full force and effect at this time.

An amendment to the Secondary Plan <u>is required</u> to facilitate the proposed development.



# **CURRENT PLANNING CONTEXT: ZONING BY-LAW**



# **Current Zone:** Residential Hamlet One Zone (RHM1)

Permitted uses in the Residential Hamlet One (RHM1) Zone include but are not limited to:

- A single detached dwelling;
- Supportive Housing Residence Type 1;
- Place of worship;
- Public or private school;
- Purposes accessory to the other permitted purposes.

A Zoning By-Law Amendment **is required** to facilitate the development.



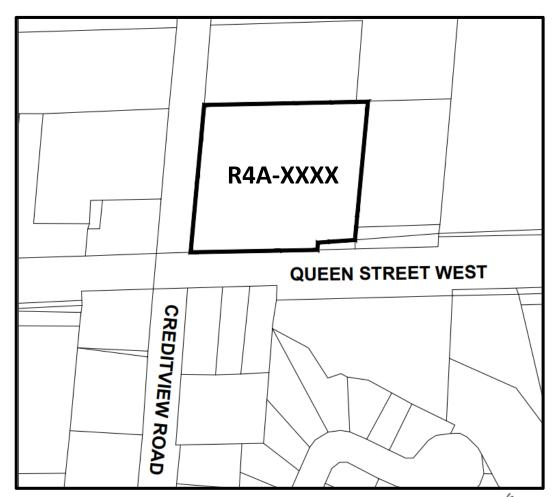




## PROPOSED PLANNING CONTEXT: ZONING BY-LAW AMENDMENT

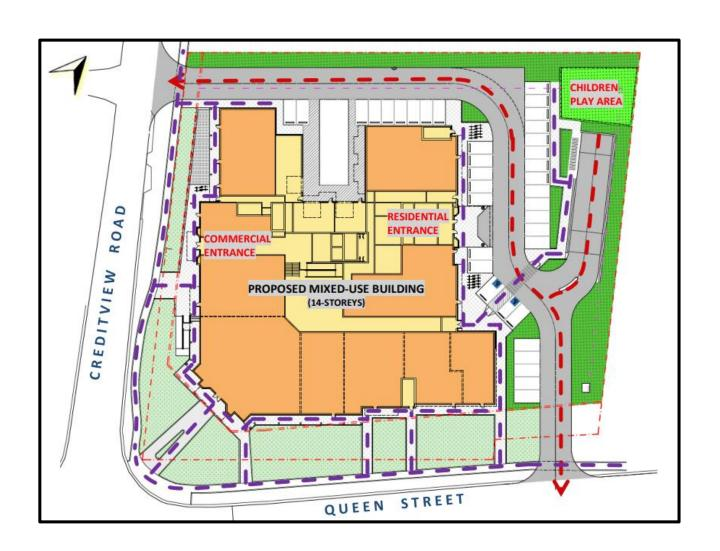
The proposed Zoning By-law Amendment will rezone the subject site from Residential Hamlet One (RHM1) to Residential Apartment A with a Special Section (R4A-XXXX).

Proposed Zone	Highlight of proposed Zone
Residential Apartment A – XXXX (R4A-XXXX)	Permitted Uses:  • Purposes permitted within the R4A zone;  • Commercial uses only in conjunction with an apartment building  Maximum Floor Space Index (excluding underground parking): 3.5  Maximum Building height (excluding mechanical penthouse): 14 storeys
	Minimum Landscaped Open Space: 10%
	<ul> <li>Minimum Parking Requirement:</li> <li>Residential – 0.85 parking spaces/ unit</li> <li>Visitors – 0.2 parking spaces/ unit</li> <li>Commercial use – 1 parking space/ 19.0 square metres</li> </ul>



# KEY ISSUES / CONSIDERATIONS

- Support for 'Housing Brampton', the City's comprehensive housing strategy and action plan.
- Appropriateness of the proposed development relative to the existing neighborhood.
- Appropriate building setbacks are implemented through the Zoning By-law Amendment process.





## **NEXT STEPS**

Notice of complete application – January 17, 2025

Circulation to departments and agencies

Notice of public meeting

### **Public Meeting (We are here)**

The public meeting is to share information with members of the public on the application, and give them the opportunity to express their perspectives and opinions for consideration in the decision making process.

Collect & Review Public, Technical and Other Comments

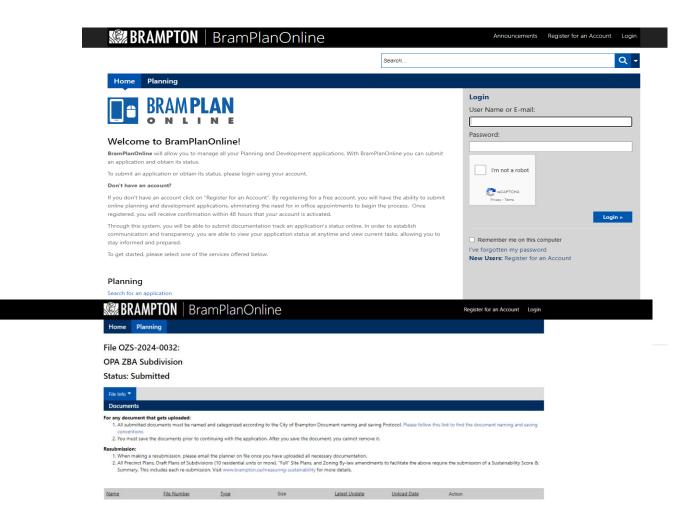
Recommendation/Final report

Appeal period



# ACCESS THE DEVELOPMENT APPLICATION

- 1. Click the BramPlan Online link: <a href="https://planning.brampton.ca/CitizenAccess/D">https://planning.brampton.ca/CitizenAccess/D</a> efault.aspx
- 2. Click the Search for An Application link: <a href="https://planning.brampton.ca/CitizenAccess/Cap/CapHome.aspx?module=Planning&TabName=Planning">https://planning.brampton.ca/CitizenAccess/Cap/CapHome.aspx?module=Planning&TabName=Planning</a>
- 3. Type the file number in the required field: File Number: **OZS-2025-0002**
- 4. On the OZS-2025-0002 file page click: The File Info Tab, and click documents to review all application drawings and documents.





## **CONTACT INFORMATION**

The report and presentation associated with tonight's meeting can be found online at www.brampton.ca on the MEETINGS and AGENDAS page.

#### City Planner contact:

Chinoye Sunny
Development Planner
City of Brampton
Chinoye.Sunny@Brampton.ca

### Applicant contact:

Sebastian Alzamora
Glen Schnarr & Associates Inc.
<a href="mailto:sebastiana@gsai.ca">sebastiana@gsai.ca</a>



