# **Preliminary Angular Plane Analysis**

## **Projection 1**

The Proposed Development and soft site developments do not penetrate the angular plane projected from Projection 1 along the western Brampton GO MTSA boundary.

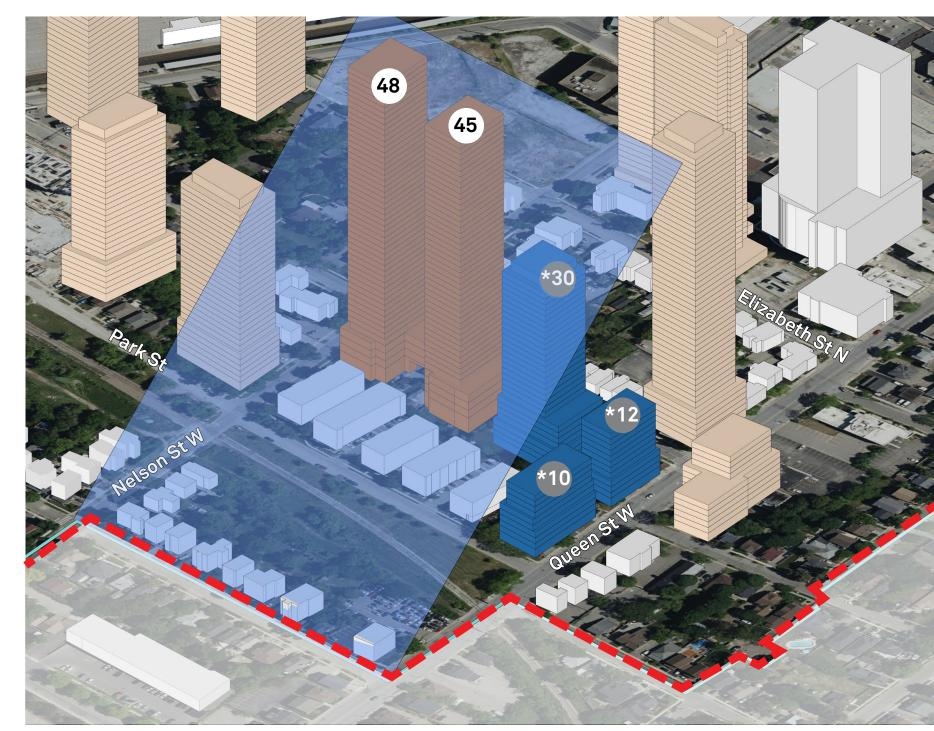
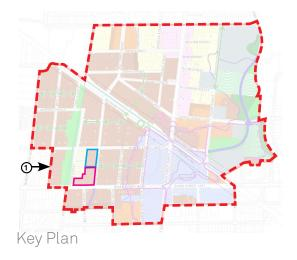


Figure 4: Angular Plane Projection 1.

## BrookMcIlroy/



### Legend

Brampton GO MTSA Boundary

Proposed Development (17-29 Mill St N & 53 Nelson St W)

Soft Sites (3-15 Mill St N, 120-148 Queen St W)

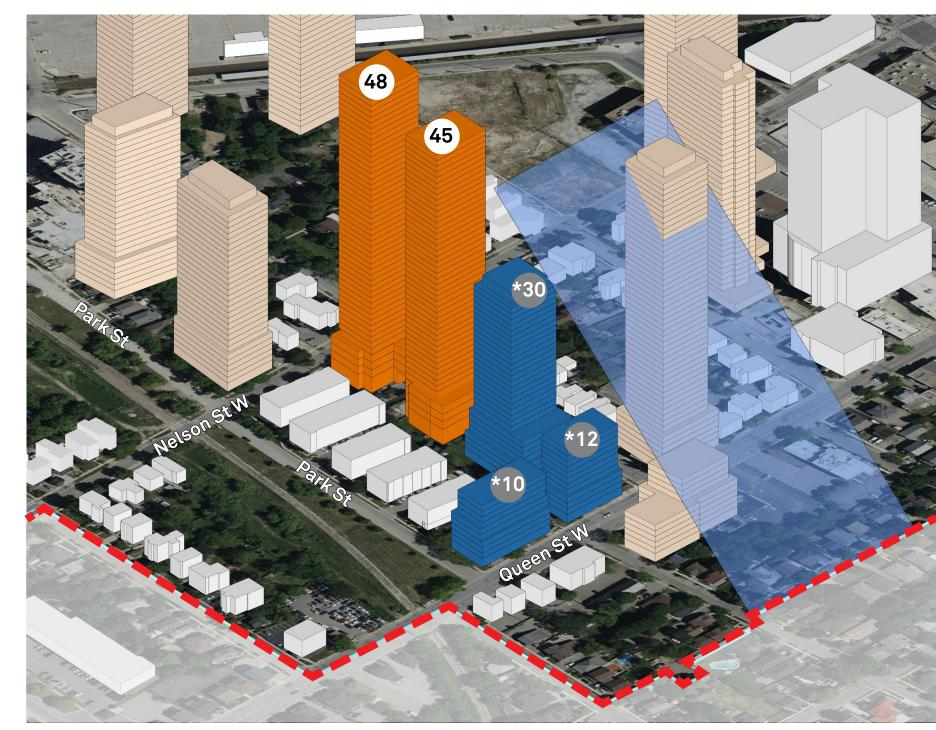
#### **Development Applications**

- **#** Height (Storeys)
  - **Conceptual Building Heights**

# **Preliminary Angular Plane Analysis**

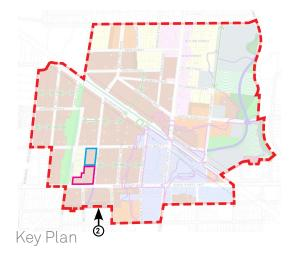
## **Projection 2**

The Proposed Development and soft site developments do not penetrate the angular plane projected from Projection 2 along the southern Brampton GO MTSA boundary.



**Figure 5:** Angular Plane Projection 2.

BrookMcIlroy/



### Legend

Brampton GO MTSA Boundary

Proposed Development (17-29 Mill St N & 53 Nelson St W)

Soft Sites (3-15 Mill St N, 120-148 Queen St W)

**Development Applications** 

- **#** Height (Storeys)
  - **Conceptual Building Heights**