# Flower City



For Office Use Only
(to be inserted by the Secretary-Treasurer
after application is deemed complete)

FILE NUMBER: 7024 0395

The Personal Information collected on this form is collected pursuant to section 45 of the Planning Act and will be used in the processing of this application.

Applicants are advised that the Committee of Adjustment is a public process and the information contained in the Committee of Adjustment files is considered public information and is available to anyone upon request and will be published on the City's website. Questions about the collection of personal information should be directed to the Secretary-Treasurer, Committee of Adjustment, City of Brampton.

# APPLICATION **Minor Variance or Special Permission**

	(Please read Instructions	6)
NOTE:	It is required that this application be filed with the Secretary-Tre accompanied by the applicable fee.	asurer of the Committee of Adjustment and be
	The undersigned hereby applies to the Committee of Adjustmenthe Planning Act, 1990, for relief as described in this application	
1.	Name of Owner(s) PAB 410-7 Limited Partnership Address 65 Queen Street West, Suite 700, To	c/o Kipling Realty Management Inc.
	OS Queen Street West, Suite 700, 11	STORIO, OTT, IVISTI ZIVIS
	Phone # (289) 813-9357 Email aabado@kiplingrealty.com	Fax #
2.	Name of Agent Maurizio Rogato - Blackthorn Address PO Box 943, Kleinburg, ON L0J 1C0	Development Corp.
	Phone # (416) 888-7159 Email mrogato@blackthorncorp.ca	Fax #
3.	Nature and extent of relief applied for (variances requested	):
	To permit an Indoor Playground being a Plac Unit 106 of an existing Multi Unit Commercial By-law does not permit the noted Place of Co noted location per Section 411 of the Zoning E	Building whereas the Zoning mmercial Recreation, within the
4.	Why is it not possible to comply with the provisions of the	bv-law?
-	The Zoning By-law does not permit the note within the noted location per Section 411 of	d Place of Commercial Recreation,
5.	Legal Description of the subject land:  Lot Number Block A  Plan Number/Concession Number Plan 896 &  Municipal Address 150 West Drive, Unit 106	Part 1, Plan 43R-11609
6.	Dimension of subject land ( <u>in metric units</u> )   Frontage	
7.	Access to the subject land is by: Provincial Highway Municipal Road Maintained All Year Private Right-of-Way	Seasonal Road  Other Public Road  Water

Particulars of all buildings and structures on or proposed for the subject land: (specify in metric units ground floor area, gross floor area, number of storeys, width, length, height, etc., where possible) EXISTING BUILDINGS/STRUCTURES on the subject land: List all structures (dwelling, shed, gazebo, etc.) Building B: 1 Storey, GrFA 19,516sqm, GFA 20,465.6sqm, L 303m, W 72.47m Building B: 1 Storey, GrFA 557.4sqm, GFA 557.4sqm, L 30m, W 21m Building C: 1 Storey, GrFA 557.88sqm, GFA 557.88sqm, L 31.5m, W 31m Building D: 1 Storey, GrFA 736sqm, GFA 736sqm, L 33m, W 25m Building E: 1 Storey, GrFA 227sqm, GFA 227sqm, L 18m, W 13.5m Building F: 1 Storey, GrFA 1,168sqm, GFA 1,168sqm, L 61.5m, W 20m PROPOSED BUILDINGS/STRUCTURES on the subject land: N/A Location of all buildings and structures on or proposed for the subject lands: (specify distance from side, rear and front lot lines in metric units) Front yard setback Bidg A: 42.68m, Bidg B: 258m, Bidg C: 138m, Bidg D:16.15m, Bidg E:30.58m, Bidg F: 5.24m Rear yard setback Bldg A: 18.6m, Bldg B: 19.43m, Bldg C: 129m, Bldg D:257.1m, Bldg E:252.8m, Bldg F: 274.5m Side yard setback NORTH Bldg A: 128.2m, Bldg B: 17.86m, Bldg C: 8.74m, Bldg D:23.32m, Bldg E:57.2m, Bldg F: 73.1m Side yard setback SQUTH Bidg A: 10.66m, Bidg B: 162.6m, Bidg C: 178.7m, Bidg D:189.2m, Bidg E:170.9m, Bidg F: 92.5m Front yard setback Rear yard setback Side yard setback Side vard setback 10. Date of Acquisition of subject land: **Commercial Plaza** Existing uses of subject property: 11. Indoor Playground being a Place of Commercial Recreation within Unit 106 of Building A 12. Proposed uses of subject property: Commercial, Industrial, Residential Existing uses of abutting properties: 13. Bldg A: 1980, Bldg B: 1995, Bldg C: 2011,
Date of construction of all buildings & structures on subject land:

Bldg D: 1995, Bldg E: 1995, Bldg F: 2006 14. 44yrs Length of time the existing uses of the subject property have been continued:

Other (specify)

Other (specify)

Other (specify)

What water supply is/existing/proposed?

Municipal

What sewage disposal is/will be provided?

Municipal

(c ) What storm drainage system is existing/proposed? Sewers

16. (a)

Well

Septic

Ditches Swales

	the subject prope					13 Lead tot	abbioses of e	pidii c
SU	ibdivision or cons							
Ye	es 🔲	No 🔯						
H :	answer is yes, pro	vide details:	File #		_	Status	<del></del>	
18. Ha	as a pre-consultati	on application	been filed?					
Ye	es 🗆	No 🔽						
19. Ha	as the subject prop	erty ever been				nor varland	æ?	
Ye	es 🔲	No 🔲	Unk	unown 📦	Z			
H.	answer is yes, pro							
	File#	Decision			Relief Relief			
	File#	Decision			Relief			
					XI			
				Signat	ure of Applica	int(s) or Aut	horized Agent	
DATED	AT THE <u>City</u>		OF	-		. ,		
	19th DAY OF				Australia	<del>~~~~~~~~~~</del>	•	
IHIS	ISIII DAY OF	ivial U()	, 20	44	1,0			
		ogato Vork					Vaughar	n
IN THE_	Region OF  ABOVE STATEMENT TO BE TRUE AN	York Ents are tri	SOI UE AND I MA	LEMNLY DE	ECLARE THA	T: CLARATION	CONSCIENT	TOUSL
IN THE	Region OF  ABOVE STATEMIT TO BE TRUE AN	York ENTS ARE TRI ID KNOWING 1	SOI UE AND I MA	LEMNLY DE	ECLARE THA	T: CLARATION	CONSCIENT	TOUSL
IN THE	Region OF  ABOVE STATEMIT TO BE TRUE AN  BEFORE ME AT THE	York ENTS ARE TRI ID KNOWING T	SOI UE AND I MA	LEMNLY DE	ECLARE THA	T: CLARATION	CONSCIENT	TOUSL
IN THE	Region OF  ABOVE STATEMIT TO BE TRUE AN  BEFORE ME AT THE  OF Vaugh	York ENTS ARE TRI ID KNOWING T	SOI UE AND I MA	LEMNLY DE	ECLARE THA	T: CLARATION	CONSCIENT	TOUSL
IN THE	Region OF  ABOVE STATEMIT TO BE TRUE AN  BEFORE ME AT THE	York ENTS ARE TRI ID KNOWING T	SOI UE AND I MA	LEMNLY DE	ECLARE THA	T: CLARATION	CONSCIENT	TOUSL
IN THE	Region OF  ABOVE STATEMIT TO BE TRUE AN  BEFORE ME AT THE OF Vaugh  Region  THIS STATEMIT TO BE TRUE AN  THIS STATEMIT TO BE TRUE AN	York  ENTS ARE TRI ID KNOWING THE INITIAL TRI ID AND THE INITIAL TRI	SOI UE AND I MA	LEMNLY DE	ECLARE THA	T: CLARATION	CONSCIENT	TOUSL
IN THE	Region OF  ABOVE STATEMENT TO BE TRUE AN  BEFORE ME AT THE  OF Vaugh  Region  THIS PROPERTY OF THE AMERICAN CONTROL OF THE AME	York  ENTS ARE TRI ID KNOWING TO HE HE HE HE HE HE HE HE HE HODY	SOI UE AND I MA	LEMNLY DE	ECLARE THA	T: CLARATION ND EFFECT	CONSCIENT	TOUSL
IN THE	Region OF  ABOVE STATEMENT TO BE TRUE AN  BEFORE ME AT THE  OF Vaugh  Region  THIS PROPERTY OF THE AMERICAN CONTROL OF THE AME	York  ENTS ARE TRI ID KNOWING THE ID IN PROVING TO THE ODAY OF THE ID IN THE	SOI UE AND I MA	LEMNLY DE	ECLARE THA	T: CLARATION ND EFFECT	I CONSCIENT AS IF MADE	TOUSL
IN THE	Region OF  ABOVE STATEMENT TO BE TRUE AND BEFORE ME AT THE OF Vaugh Region THIS STATEMENT TO BE TRUE AND THIS STATEMENT TO BE TRUE AND THIS STATEMENT TO BE TRUE AND THE TRUE	York  ENTS ARE TRI ID KNOWING TO HE HE HE HE HE HE HE HE HE HODY	SOI UE AND I MA	LEMNLY DE	ECLARE THA	T: CLARATION ND EFFECT	I CONSCIENT AS IF MADE	TOUSL
IN THE	Region OF  ABOVE STATEMENT TO BE TRUE AND BEFORE ME AT THE OF Vaugh Region THIS STATEMENT TO BE TRUE AND THIS STATEMENT TO BE TRUE AND THIS STATEMENT TO BE TRUE AND THE TRUE	York  ENTS ARE TRI DE KNOWING TO HE HE HE HAN DAY OF THE HONY HONY HONATOO	UE AND I MA	LEMNLY DE	ECLARE THA	T: CLARATION ND EFFECT	I CONSCIENT AS IF MADE	TOUSL
IN THE	Region OF  ABOVE STATEMENT TO BE TRUE AND BEFORE ME AT THE ADDRESS OF Vaugh Region  THIS COMMISSIONER SEA	York ENTS ARE TRI DENOWING TO HE HE HE HAN DAY OF TRI ONLY HONY HONY HONY HONY HONY HONY HONY HON	UE AND I MATTHAT IT IS OF	LEMNLY DE	ECLARE THA	T: CLARATION ND EFFECT	I CONSCIENT AS IF MADE	TOUSL
IN THE	Region OF  ABOVE STATEMENT TO BE TRUE AND BEFORE ME AT THE OF Vaugh Region THIS STATEMENT TO BE TRUE AND THIS STATEMENT TO BE TRUE AND THIS STATEMENT TO BE TRUE AND THE TRUE	York ENTS ARE TRI DENOWING TO HE HE HE HAN DAY OF TRI ONLY HONY HONY HONY HONY HONY HONY HONY HON	UE AND I MATTHAT IT IS OF	LEMNLY DE	ECLARE THA	CLARATION ND EFFECT	I CONSCIENT AS IF MADE	TOUSL
IN THE	Region OF  ABOVE STATEMENT TO BE TRUE AND BEFORE ME AT THE ADDRESS OF Vaugh Region  THIS COMMISSIONER SEA	York  ENTS ARE TRI ID KNOWING TO HE HE HE HAND HONO HONO HONO HONO HONO HONO HONO HO	UE AND I MATERIAL IT IS OF	LEMNLY DE	ECLARE THA	CLARATION ND EFFECT	I CONSCIENT AS IF MADE	TOUSL
IN THE	Region OF  ABOVE STATEMENT TO BE TRUE AN  BEFORE ME AT THE  OF Vaugh  Region  THIS 20 22  A Commissioner etc.  Gresent Official Plan  Present Official Plan  The present official Plan	York  ENTS ARE TRI DENOMING TO THE TRI DENOMING TO THE TRI DAY OF TRI TO DAY OF TRI TO DESIGNATION: The Designation: The Designation: The Designation:	UE AND I MATTER IT IS OF	LEMNLY DE  AKE THIS S  F THE SAM  Signa  USE ONLY	ecLARE THA SOLEMN DEC E FORCE AI ature of Appli	CLARATION ND EFFECT	CONSCIENT AS IF MADE	TOUSL
IN THE	Region OF  ABOVE STATEMENT TO BE TRUE AND BEFORE ME AT THE OF Vaugh Region  THIS CHARLES TO THE ADDRESS TO THE	York  ENTS ARE TRI DENOMING TO THE TRI DENOMING TO THE TRI DAY OF TRI TO DAY OF TRI TO DESIGNATION: The Designation: The Designation: The Designation:	FOR OFFICE	LEMNLY DE  AKE THIS S  F THE SAM  Signa  USE ONLY	ecLare That SOLEMIN DECEMENT D	CLARATION ND EFFECT	CONSCIENT AS IF MADE  DOTIZED Agent  DM1A-16  Sults of the	TOUSL
IN THE	Region OF  ABOVE STATEMENT TO BE TRUE AND BEFORE ME AT THE OF Vaught Region THIS CITE TO BE TRUE AND THIS CITE TO BE TRUE AND THIS CITE TO BE TRUE AND THIS CITE TO BE TRUE TO B	York  ENTS ARE TRI DENOWING TO THE TRI DENOMING TO THE TRI DENOMING TO THE TRI DAY OF TRI DAY OF TRI	FOR OFFICE	LEMNLY DE  AKE THIS S  F THE SAM  Signa  USE ONLY	ecLare That SOLEMIN DECEMENT D	CLARATION ND EFFECT	CONSCIENT AS IF MADE  DOTIZED Agent  DM1A-16  Sults of the	TOUSL
IN THE	Region OF  ABOVE STATEMENT TO BE TRUE AN BEFORE ME AT TO OF Vaugh Region  THIS CITY OF CITY OF VAUGH Region  THIS COMMISSIONER OF CITY	York  ENTS ARE TRI ID KNOWING TO HE	FOR OFFICE	LEMNLY DE  AKE THIS S  F THE SAM  Signa  USE ONLY	ecLare That SOLEMIN DECLE FORCE AN ature of Applicature of Applica	cant or Auth	CONSCIENT AS IF MADE  DOTIZED Agent  DM1A-16  Sults of the	TOUSL

## **APPOINTMENT AND AUTHORIZATION OF AGENT**

To: The Secretary-Treasurer
Committee of Adjustment
City of Brampton
2 Wellington Street West
Brampton, Ontario
L6Y 4R2
coa@brampton.ca

LOCATION OF THE SUBJECT LAND: 150 West Drive, Unit 106
PAB 410-7 Limited Partnership c/o Kipling Realty Management Inc
please print/type the full name of the owner(s)
he undersigned, being the registered owner(s) of the subject lands, hereby authorize
Maurizio Rogato - Blackthorn Development Corp.
please print/type the full name of the agent(s)
o make application to the City of Brampton Committee of Adjustment in the matter of an application for minor variance with respect to the subject land.
Dated this 18 <sup>th</sup> day of MARCH, 2024.
(signature of the owner[s], or where the owner is a firm or corporation, the signature of an officer of the owner.)
Mark Boden
(where the owner is a firm or corporation, please print or type the full name of the person signing.)

NOTE: If the owner is a firm or corporation, the corporate seal shall be affixed hereto.

NOTE: Unit owners within a Peel Standard Condominium Corporation are to secure authorization from the Directors of the Condominium Corporation in a form satisfactory to the City of Brampton, prior to submission of an application. Signatures from all Members of the Board of Directors are required.

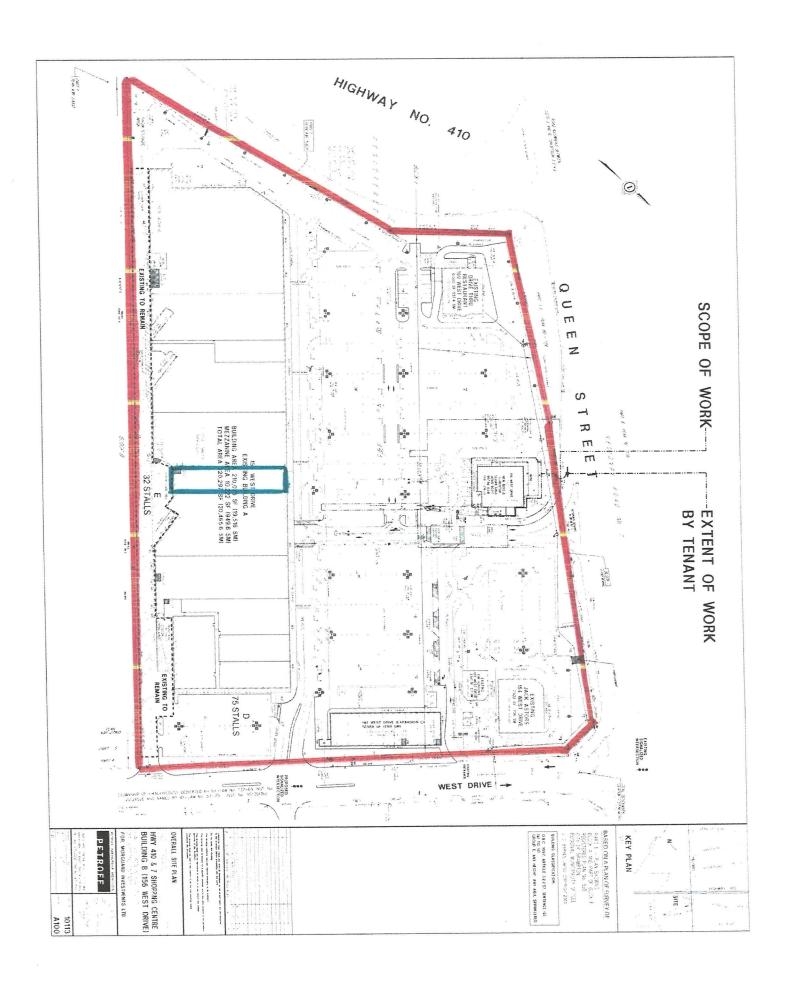
## **PERMISSION TO ENTER**

To: The Secretary-Treasurer
Committee of Adjustment
City of Brampton
2 Wellington Street West
Brampton, Ontario
L6Y 4R2
coa@brampton.ca

LOCATION	N OF THE SUBJECT L	AND:150 V	West Drive, Unit 106	
I/We,	PAB 410-7 Lim	nited Partnership o	c/o Kipling Realty Management I	nc
.,,,,,,,,,,,,,,,,,,,,,,,,,,,,,,,,,,,,,,		please print/type the full	Il name of the owner(s)	
the City of the above application	F Brampton Committee noted property for the n for Minor Variance ar	of Adjustment and City purpose of conducting	subject land, hereby authorize the Members ity of Brampton staff members, to enter up ga site inspection with respect to the attach	on
Dated this	18 <sup>TH</sup> day of	MARCH 2	, 20 <u>24</u> .	
(signati	ure of the owner[s], or whe	re the owner is a firm or corp	rporation, the signature of an officer of the owner.)	
		Boden		
(	where the owner is a firm of	or corporation, please print o	or type the full name of the person signing.)	

 ${\it NOTE:}\ \ \textit{If the owner is a firm or corporation, the corporate seal shall be affixed hereto}.$ 

NO DISCUSSION SHALL TAKE PLACE BETWEEN THE COMMITTEE MEMBERS AND THE APPLICANT DURING THE SITE INSPECTION



# Interior Afterwhilen

# Interior Playground

150 West Drive Brampton Unit 106

### SCOPE OF WORK

INTERIOR ALTERATIONS FOR AN INDOOR PLAYGROUND.

#### DRAWING LIST:

A1.0 SITE PLAN & OBC MATRIX A1.1 KEY PLAN A2.0 EXISTING DEMOLISHING PLAN A3.0 PROPOSED PLAN A4.0 PROPOSED CEILING PLAN


M1.0 MECHANICAL SPECIFICATIONS M2.0 LEGEND & SCHEDULE M3.0 HVAC PLAN

M4.0 PLUMBING PLAN M5.0 DRAINAGE PLAN M6.0 PLUMBING MATERIAL & NOTES


M7.0 SPRINKLER PLAN

E1.0 LIFE SAFETY PLAN - FIRE ALARM & EMERG. LIGHT

SUBJECT BUILDING 150 WEST DRIVE BRAMPTON ON



tem	ONTARIO E	NICJIUS	G CODI	E DATA F	PARTS (	3		OBC	RELETEN	Cl
1	Project Descriptio	n:		L New		■ Port	1'	Part 3		□Fort 9
	150 West Drive U Brampton CN		onge of U	∏ Add	1	11.1 to 11	.1	1.1.2		1.1.2 9.10.13
2	Major Oscupanc,		William Control State of Fig. 1, 1987	.,,,			1	3.1.2.1.		9,10.2
3	OF Aiea (m)2 Ex		803.5	New	803.5	Total		1.4.1.2.		1.4.1.2.
4	Cross Area (m)?	([xis	ting			"stot		1.4.1.2.		1,4,1,2,
5	Humber of Storey	s Abo	va Greda	1	Balow Gra	de C		3.2 1.1 8	1.4.1.2.	1,1,2,4
6	Number of Street	s / Acce	ss Routes	. 2				3.2.2.10	& 3.2.5.	9,10.20
7	Building Classifica	tion Group	A2	,				3,2,2,20	83	9.10.2
8	Sprinkler System	Proposed			entire baseme in theu not rec	ont only of roof ra	ting	3.2.2.20- 3.2.1.5 3.2.2.17	63	9.10.8
9	Standpipe require	:			Yes	No		3.2.9		N/A
10	Fire Aların require			~~~~~~~~~~~	Yes			3,2.4	***************************************	9.10.18.2
11	Water Service /	-0.0 to 10 10 10 10 10 10 10 10 10 10 10 10 10	Adequate		Ycs			3.2.5.7		N/A
12	High Building				Yes	ii lo		3.2.6		N/A
.3	Permited Constru Actual Construct					e 🛭	Both Both	3.2.2.20	.83	9.10.6
´ 4	Mezzanine(s) Arac		N/A					3.2.1.1.(3	)-(8)	9.10.4.1
	1s: Foor 1st Foor Mezzarine 2nd Floor	Occuper	10y A2 10y A2 10y W/A	ood	150 10 N/A N/A		- 1	ees)		
΄6	Barrier - free litesio				Yes		(Exp din)	3.6		9.5.2
. 7	Fazardous Substa				Yes	I No ■ No	(Exb GoV)		k 3.3 1.19	9.10.1.3(4)
18	Fuzirious substi		nto! Asses	na h Lann	~~~~~~	on Design	res I		& 3 2.2.15	9.13.8
10	Required		FRE		1	escripulon	1	.,,,,,,,,,,,,,,,,,,,,,,,,,,,,,,,,,,,,,,	0 2.2.10	9.10.9
	Fire Floor			lours		N / A				
	Resistorce Root			four3	+					
		onine .		lours	†					
			parting M		Lis	es Design	110.			
					or Gescription (SC-2)			ļ		
	1100	'S	N/A ;	iours	N / A			1		
	Roof N/A Hours			1						
	Vezzoning N/A Hours				1					
19	Spetia Separatia	ı - Cans	struction s	CxterioRCV	TFA C VC D	MENTS		3.2.3		9.10.14
* him of \$ 148	Wall Area of	L.D.		Permitted	Proposed	anger exercises and	Listed	Comb	. Comp. Const.	Yon - cor
	EBF	m	or	Max. % of	% of	(Hours)	Design	or Const	. Hone.	Constr.
	(m² )		8/L	Openings	Openings	1	Descript	ion	Cledeing	
	South	*****************		.00		1				
	Vorth			100						
				100 100				<b>1</b>		



#### JHD Engineering Inc.

7181 Yonge Street, Unit 290 Thomhill, ON L3T 0C7



### Playground

150 West Drive Unit 105 Brampton, ON

Project number

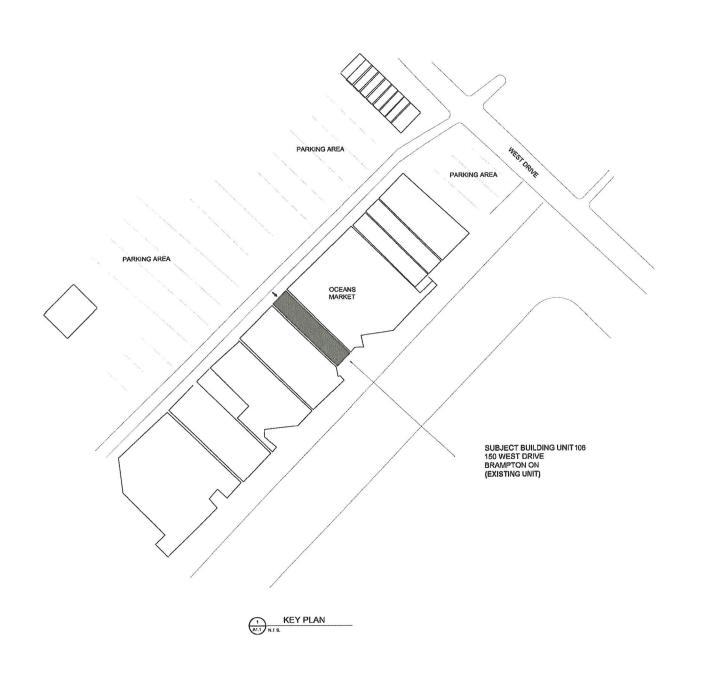
 Drawn
 MW
 Scale (Arch D)

 Checked
 Jit
 Date
 Nov 2023

Project Info / OBC Matrix

Drawing No.

A1.0





7181 Yonge Street, Unit 290 Thomhill, ON L3T 0C7




### Playground

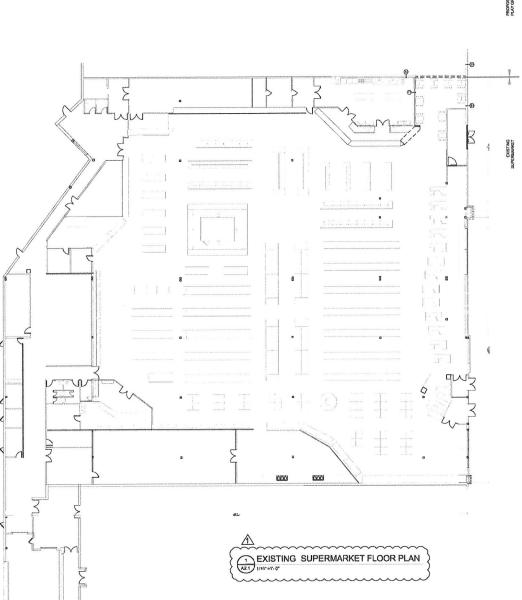
153 West Drive Unit106 Brampton, ON


Drawn	M	Scale	AS DRAWIN (Arch D)
Checked	ЛН	Date	Nov 2023

Drawing No.

A 1.1







7181 Yonge Street, Unit 290 Thomhill, ON L3T 0C7



### Playground

150 West Drive Un:t106 Brampton, ON

Project number

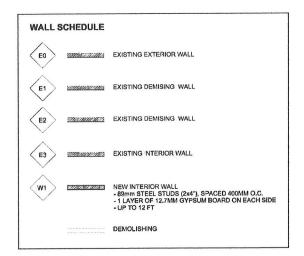
 Drawn
 Mil
 Scale (Arch D)

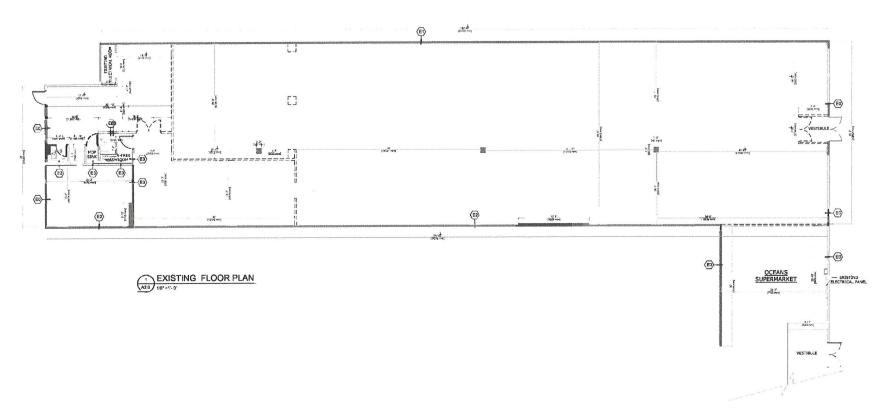
 Checked
 JII
 Date
 Nov 2023

Existing Supermarket -Demolishing

Drawing No.

A 2.1







7181 Yonge Street, Unit 290 Thornhill, ON L3T 0C7



### Playground

150 West Drive Unit106 Brampton, ON

Project number

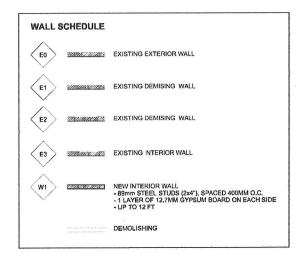
Drawn IfW Scale AS DRAWING (Arch D)

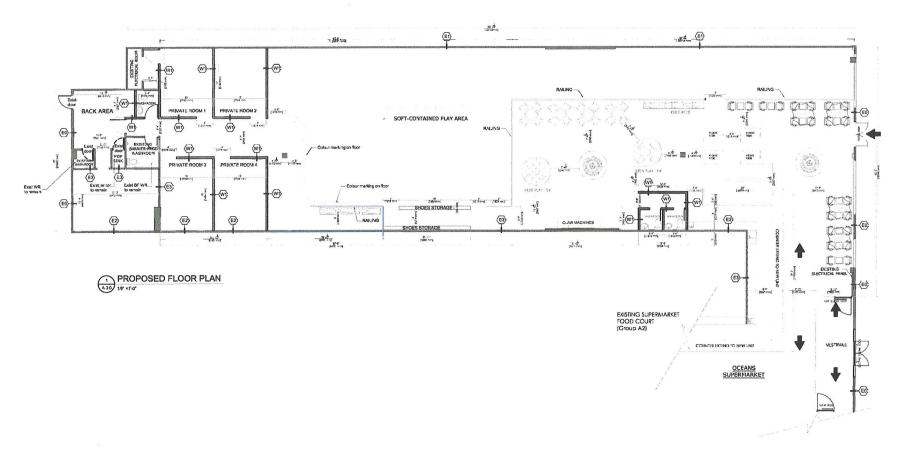
Checked JH Date Nov 2023


Existing Floor Plan - Demolishing

Drawing No.

A 2.0







7181 Yonge Street, Unit 290 Thornhill, ON L3T 0C7



#### Playground

150 West Drive Unit106 Brampton, ON

Project number

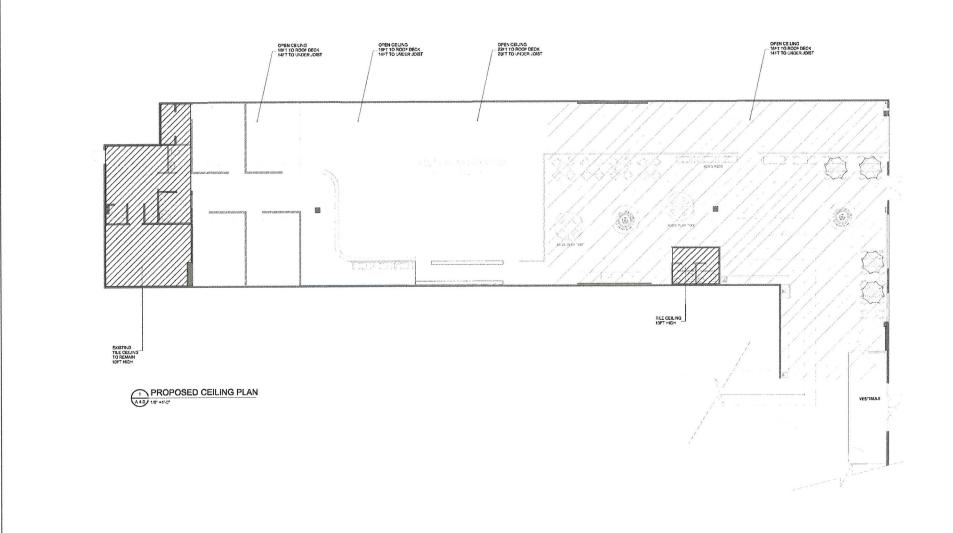
Drawn Mil


| Drawn | Mil | Scale | AS DRAWING (Arch D) | | Checked | JH | Date | Nov 2023 |

Proposed Floor Plan

Drawing No.

A 3.0





7181 Yonge Street, Unit 290 Thomhill, ON L3T 0C7



### Playground

150 West Drive Unit106 Brampton, ON

Drawn	NU	Scale	AS DRAWIN (Arch D)
Checked	Ju	Date	Nov 2023

Drawing No. A4.0



Land Development | Land Use Planning | Project Management | Government Relations

# DELIVERED BY EMAIL & COURIER

March 21, 2024

# City of Brampton

Committee of Adjustment 2 Wellington Street West Brampton, ON L6Y 4R2

Attention: Ms. Clara Vani, Legislative Coordinator, Secretary Treasurer,

**Committee of Adjustment** 

**RE:** Application for Minor Variance

150 West Drive, Building A, Unit 106

Tax Assessment Roll No. 10-09-0-023-08010-0000, Ward 3

Block A, Plan 896 & Part 1, Plan 43R-11609

City of Brampton, Region of Peel

Dear Madam,

In accordance with the *Planning Act*, as amended, our office is pleased to submit a Minor Variance Application to seek relief from the *City of Brampton Zoning By-law No. 270-2004*, as amended.

The proposed Minor Variance Application seeks permission to permit the following:

1. To permit an **Indoor Playground** being a **Place of Commercial Recreation within Unit 106** of an existing Multi Unit Commercial Building whereas the Zoning By-law does not permit the noted Place of Commercial Recreation, within the noted location per Section 411 of the Zoning By-law.

Relief from the Zoning By-law is required as the above-mentioned Place of Commercial Recreation is not permitted in accordance with the existing use permissions applicable to the above captioned land, zoned 'Commercial C3-Section 411' per the *City of Brampton Zoning By-law No. 270-2004*, as amended.

Email: mrogato@blackthorncorp.ca www.blackthorncorp.ca Tel: (416) 888-7159

## **Property Location & Description**

The lands subject to the enclosed Minor Variance Application are located within the City of Brampton, forming part of Ward 3, and located west of West Drive, east of Highway 410, south of Queen Street East, and Clark Blvd. ("Subject Lands").

The Subject Lands contain six (6) existing commercial structures including a Multi Unit Commercial Structure and associated surface parking with existing Site Accesses from Queen Street East and two accesses from West Drive.

The Subject Lands are serviced by existing municipal water and wastewater services.

The Subject Lands are municipally addressed as 150 West Drive and legally described as Block A, Plan 896 & Part 1, Plan 43R-11609.

The Subject Lands have a total Site Area of approximately 7.41 Hectares (18.3 Acres).

The proposed Minor Variance pertains to Unit 106 within the existing Multi Unit Commercial Building, unit of which has a Total Gross Floor Area (GFA) of approximately 827 Square Metres and the Building having a total GFA of approximately 20,465.6 Square Metres (220,297 Square Feet).

Units 104 and 105 are presently being utilized as a Grocery Store (e.g., Oceans Supermarket) and the proposed Minor Variance will facilitate the expansion of the existing use into Unit 106, while permitting an Indoor Playground for patrons to use within Unit 106.

The Subject Lands have a total of 1,035 Surface Parking Spaces with 600 Parking Spaces attributed to the Multi Unit Commercial Building, shown as Building 'A' on the enclosed Site Plan.

Immediate, surrounding land uses include existing residential dwellings to the north of the Subject Lands, existing commercial and industrial uses to the east, existing industrial uses to the south, along with Highway 410 to the west of the Subject Lands.

# **Existing Land Use Policies & Regulations**

The Subject Lands are subject to Provincial Plans and Policies including A Place to Grow: Growth Plan for the Greater Golden Horseshoe (2020 Consolidation) and Provincial Policy Statement, 2020.

The Subject Lands are located within the City's Central Area and designated 'Residential' per the City of Brampton Official Plan and 'Central Area Mixed Use' per the City of Brampton Queen Street Corridor Secondary Plan Area 36.

The Subject Lands are zoned 'Commercial C3-Section 411' per the *City of Brampton Zoning Bylaw No. 270-2004*, as amended.

# **Proposed Minor Variance**

As mentioned, the enclosed Minor Variance Application seeks relief from the *City of Brampton Zoning By-law No. 270-2004*, as amended.

Specifically, the enclosed Minor Variance Application seeks permission to permit the following:

1. To permit an **Indoor Playground** being a **Place of Commercial Recreation within Unit 106** of an existing Multi Unit Commercial Building whereas the Zoning By-law does not permit the noted Place of Commercial Recreation, within the noted location per Section 411 of the Zoning By-law.

As mentioned, the proposed Minor Variance will facilitate the expansion of the existing use into Unit 106, while permitting an Indoor Playground for patrons to use within Unit 106.

## **Planning Justification**

The proposed Minor Variance Application represents minor departures from the Zoning By-law, maintains the general intent of the Zoning By-law, meets the general intent of the Official Plan, are minor in nature and are representative of an appropriate use of the Subject Lands.

## Purpose and General Intent of Official Plan:

Section 4.1 of the *City of Brampton Official Plan* outlines the Objectives and Policies applicable to the Central Area. Per Section 4.1.2 a full range of uses are permitted, within the Central Area including commercial and entertainment uses. Presently, the Subject Lands are being utilized for commercial use and the request to permit an Indoor Playground being a Place of Commercial Recreation, within Unit 106, will help sustain the continued use of the Subject Lands including the expansion of the existing Supermarket use.

Further, Section 4.2.1 of the Official Plan states that the Residential designations shown on Schedule "A" permit predominantly residential land uses including a full range of dwelling types with Complimentary Uses, permitted, such as commercial uses.

In accordance with the *Queen Street Corridor Secondary Plan Area 36*, the Subject Lands are designated as 'Central Area Mixed Use' being within Community Improvement Area and Special Study Area No. 2.

The Secondary Plan recognizes the existing commercial uses and their function within the community. The proposed Minor Variance will sustain the continued use of the Subject Lands for commercial uses, notably a Supermarket within an existing Multi Unit Commercial Building. The addition of an Indoor Playground being a Place of Commercial Recreation is a complimentary use to the existing Supermarket which is proposed to be expanded to permit the Indoor Playground for use by patrons.

Accordingly, the requested variance supports the continued use of the Subject Lands, as intended, being a mix of commercial uses within the Central Area and therefore, the proposed Minor Variance conforms to the general intent of the Official Plan including the applicable Secondary Plan.

## Purpose and General Intent of the Zoning By-law:

As mentioned, the Subject Lands are zoned 'Commercial C3-Section 411' per the *City of Brampton Zoning By-law No. 270-2004*, as amended.

The applicable zoning provisions do not permit an Indoor Playground being a Place of Commercial Recreation, as defined, within the Zoning By-law.

Accordingly, relief is required, from the Zoning By-law requirements to permit the Indoor Playground or Place of Commercial Recreation is required.

The applicable site-specific zone permits a wide range of Commercial uses including the existing Supermarket, presently located within Unit 104 and 105. The addition of an Indoor Playground will facilitate the expansion of the Supermarket into the adjacent Unit (e.g., Unit 106). The use is complimentary to the existing Commercial use and will permit the children of patrons to use the Indoor Playground. The enclosed Floor Plan includes typical programming of an Indoor Playground including seating, play areas with rides and play equipment, storage, and individual rooms.

The Subject Lands has sufficient surface parking to accommodate both the existing uses and proposed minor addition of the proposed Indoor Playground or of Commercial Recreation.

Being located within the Central Area, the Subject Lands do not have a minimum parking requirement per amending By-law No. 259-2020.

Further, the proposed use will be reviewed as part of an Interior Alteration Permit, assuring all structural, mechanical and safety requirements are properly implemented for the playground.

Accordingly, the proposed Minor Variance maintains the general intent and purpose of the Zoning By-law with no demonstratable, adverse impacts onto adjacent uses arising from the proposed Indoor Playground within the existing Multi Unit Commercial Building.

## Desirable and Appropriate Development of Land:

The proposed Minor Variance does not pose adverse impacts to the surrounding land uses or the existing commercial uses within the plaza.

As mentioned, the addition of an Indoor Playground being a Place of Commercial Recreation is a complimentary use to the existing Supermarket, which is proposed to be expanded to permit the Indoor Playground for use by patrons.

Accordingly, the proposed Minor Variances represent appropriate use of the Subject Lands sustaining the existing Supermarket, by adding a complimentary use for children of shopping patrons.

## Minor in Nature:

The proposed Minor Variance is representative of a minor departure from the Zoning By-law permitted use(s) requirements, in that, the applicable Zone permits a wide range of commercial uses and the addition of a Place of Commercial Recreation, as an Indoor Playground, is complimentary to the existing uses including the Supermarket which will be expanded to incorporate the Indoor Playground for children of shopping patrons to utilize.

Accordingly, the proposed Minor Variances are minor in nature and pose no adverse impacts to the Subject Lands or surrounding area.

Based on the above, applicable policies and regulations, it is my professional opinion the proposed Minor Variance Application is representative of good land use planning and conforms to the test set out within the *Planning Act*.

## **Submission Items**

In support of a complete application for the enclosed Minor Variance Application, our office is pleased to provide the following Submission Requirements:

- > One (1) copy of this Cover Letter, as prepared by the undersigned.
- ➤ One (1) original copy of a fully completed Minor Variance Application Form including Agent Authorization Form and Permission to Enter Form, as prepared by the undersigned and executed by the Registered Owner.
- Two (2) copies of a Site Plan, sized at 8.5 x 14, depicting the Entire Site including all existing buildings, a Site Plan including a Key Plan depicting Building A, Existing Floor Plan of Units 104 and 105 (Supermarket), Existing Floor Plan and Proposed Floor Plan and Ceiling Plan of Unit 106 (Indoor Playground Expansion), as prepared by Petroff Partnership Architects and JHD Engineering Inc.
- ➤ One (1) cheque in the amount of \$2,838.00 made payable to Treasurer, City of Brampton and representing the required Application Fee.

End of Submission Items enclosed.

## Committee of Adjustment Hearing & Public Notice

It is respectfully requested the enclosed Minor Variance Application be considered at the **April** 23<sup>rd</sup>, 2024, Committee of Adjustment Hearing.

Please contact the undersigned to provide any comments and Public Notice requirements for the enclosed Minor Variance Application.

Your attention regarding the processing of the enclosed Minor Variance Application is greatly appreciated.

Should you have any questions or require further information, please do not hesitate to contact the undersigned.

Yours truly,

BLACKTHORN DEVELOPMENT CORP.

Maurizio Rogato, B.U.R.Pl., M.C.I.P., R.P.P.

Principal

Copy:

Client.

# **Zoning Non-compliance Checklist**

File No.	11 25
A-200	24-0095

Applicant: PAB 410-7 Limited Partnership c/o Kipling Realty Management Inc.

Address: 150 West

Zoning: C3-411 AND M1A-163 By-law 270-2004, as amended

Category	Proposal	By-law Requirement	Section #
USE	To permit a place of commercial recreation (indoor playground)	Whereas the By-law does not permit the use.	411.1
LOT DIMENSIONS AREA / DEPTH / WIDTH			
BUILDING SETBACKS FRONT / SIDE / REAR			
BUILDING SIZE			
BUILDING HEIGHT			
COVERAGE			
BELOW GRADE ENTRANCE			
ACCESSORY STRUCTURE SETBACKS			
ACCESSORY STRUCTURE SIZE / HEIGHT			
MULTIPLE ACCESSORY STRUCTURES			
DRIVEWAY WIDTH			
LANDSCAPED OPEN SPACE			
ENCROACHMENTS			
PARKING			
SCHEDULE "C"			

AMANDA DICKIE	
Reviewed by Zoning	
MARCH 21.24	
Date	